

ESSO AUSTRALIA PTY LTD

Development Licence Application – Attachment 2: Figures and Maps

Hastings Generation Project

Rev	Date	Description	Ву	Checked	Approved
А	2/09/2021	Draft	WP		
0	22/11/2021	For use	WP	BL	BL

619-21003-AUCL-EM-RGPER-001

Page i

HASTINGS GENERATION PROJECT

DEVELOPMENT LICENCE APPLICATION – ATTACHMENT 2: FIGURES AND MAPS



List of Figures

Figure 1: Regional Setting of Ethane Disposition Project – Mornington Peninsula, Victoria	3
Figure 2: Ethane Disposition Project	4
Figure 3: Power Plant Layout	5
Figure 4: Solar Titan 130 Turbine	6
Figure 5: Photograph of Transmission line Looking West to Long Island Drive	7
Figure 6: Photograph of Entrance to Power Plant from Bayview Road	8
Figure 7: Bunding Arrangements for Turbine Generators	9
Figure 8: Turbine Generator, Platforms and Walkways	10
Figure 9: Stack	11



Figure 1: Regional Setting of Ethane Disposition Project – Mornington Peninsula, Victoria





Figure 2: Ethane Disposition Project





SKETCH 013 ESSO FPP PLOT PLAN ON GOOGLE EARTH 15-10-21 HASTINGS GENERATION PROJECT

DEVELOPMENT LICENCE APPLICATION – ATTACHMENT 2: FIGURES AND MAPS




Figure 3: Power Plant Layout

Note: Control/Equipment room location in relation to generators not as depicted





Figure 4: Solar Titan 130 Turbine



619-21003-AUCL-EM-RGPER-001



Figure 5: Photograph of Transmission line Looking West to Long Island Drive





Figure 6: Photograph of Entrance to Power Plant from Bayview Road

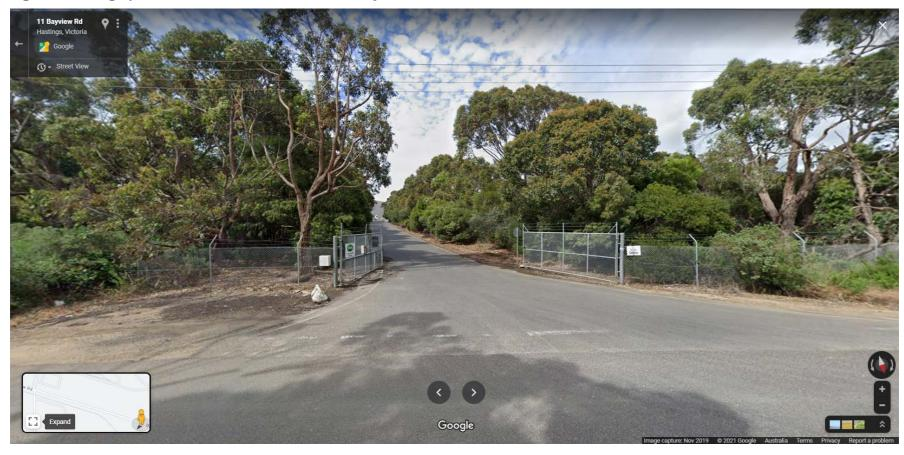




Figure 7: Bunding Arrangements for Turbine Generators

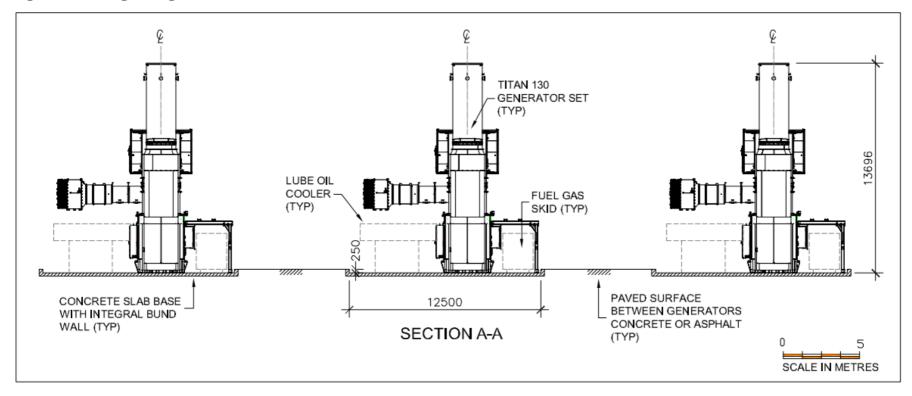




Figure 8: Turbine Generator, Platforms and Walkways






Figure 9: Stack

